

Planning Committee A

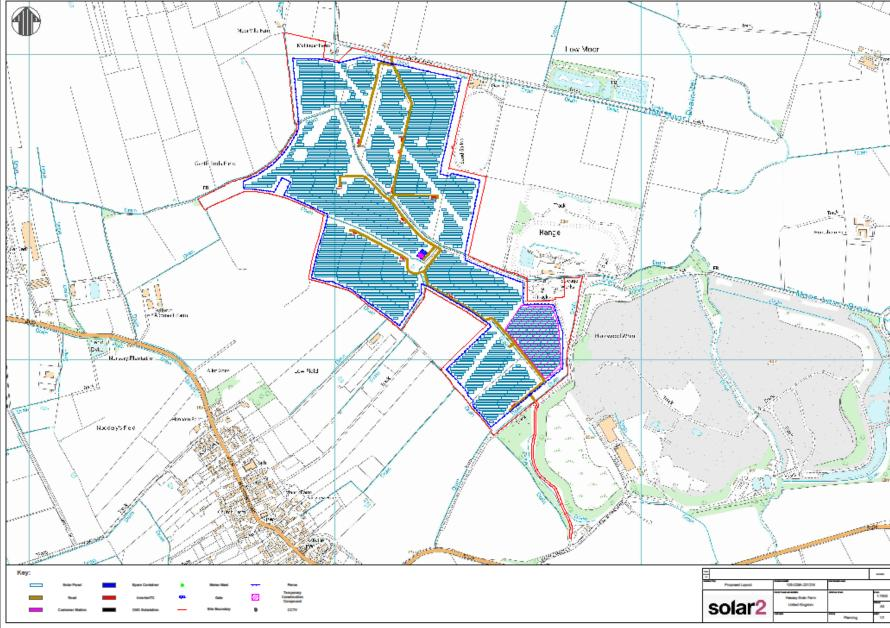
To be held on 8th February 2024

23/00626/FULM - Agricultural Land To The South Of, Low Moor Lane, Hessay, York

Installation of a solar farm and associated infrastructure, including control station, DNO substation, access tracks, inverters and other auxiliary infrastructure



Site Location Plan





Eastern Boundary





Site from North





Site from North (2)





Site From North West





Site From Tinker Lane



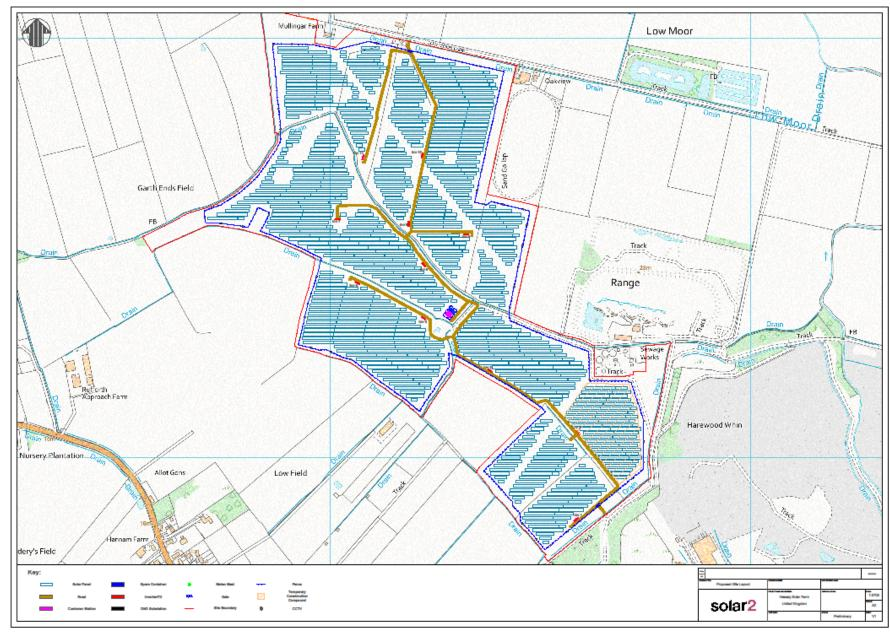


Site from Harewood Whin

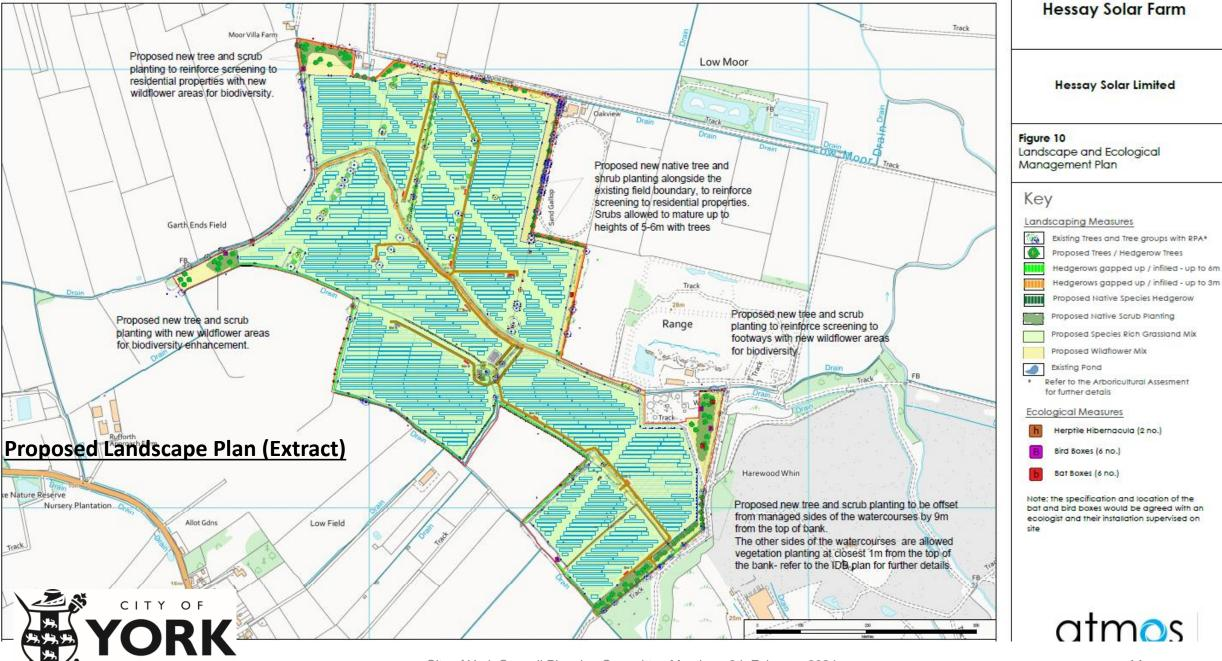




Proposed Site Layout Plan







Proposed Native Species Hedgerow

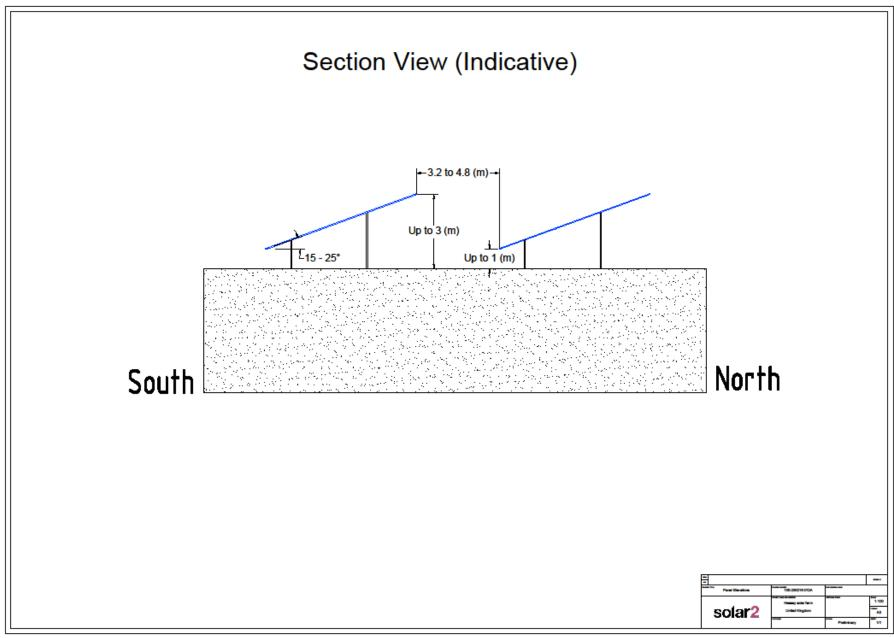
Proposed Species Rich Grassland Mix

Refer to the Arboricultural Assesment

bat and bird boxes would be agreed with an ecologist and their installation supervised on

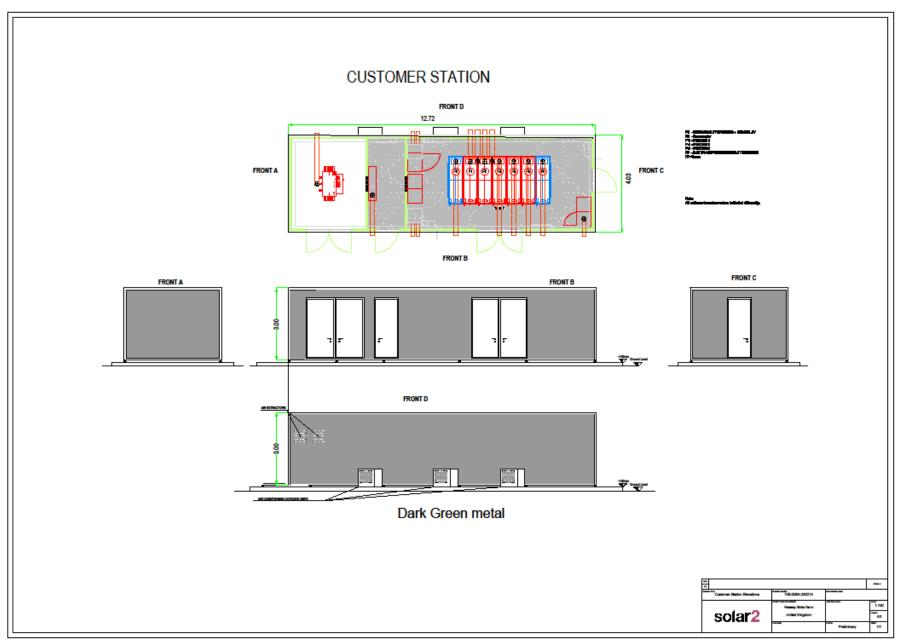


Section View of Solar Panels



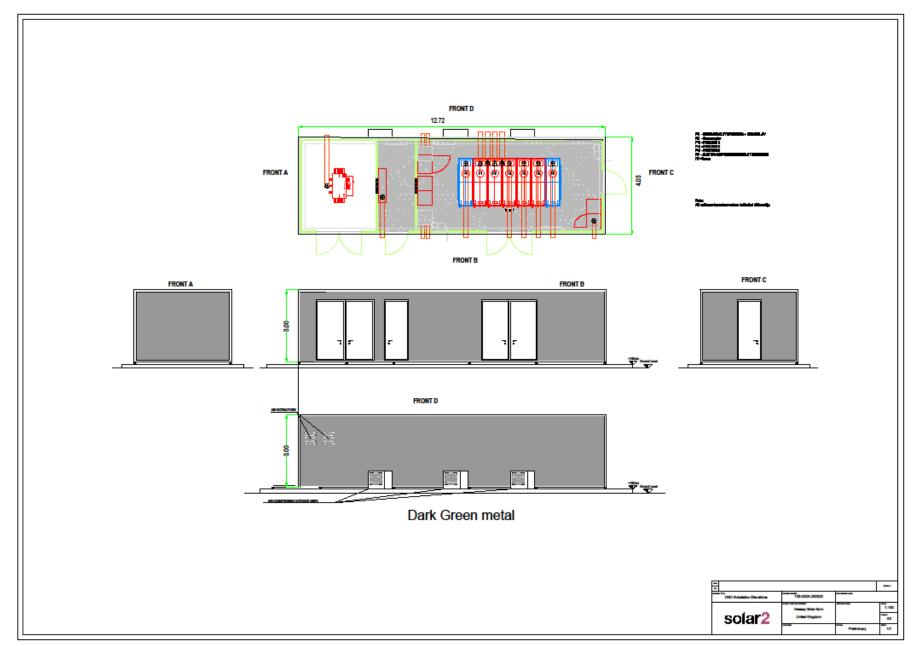


Proposed Customer Sub Station Details



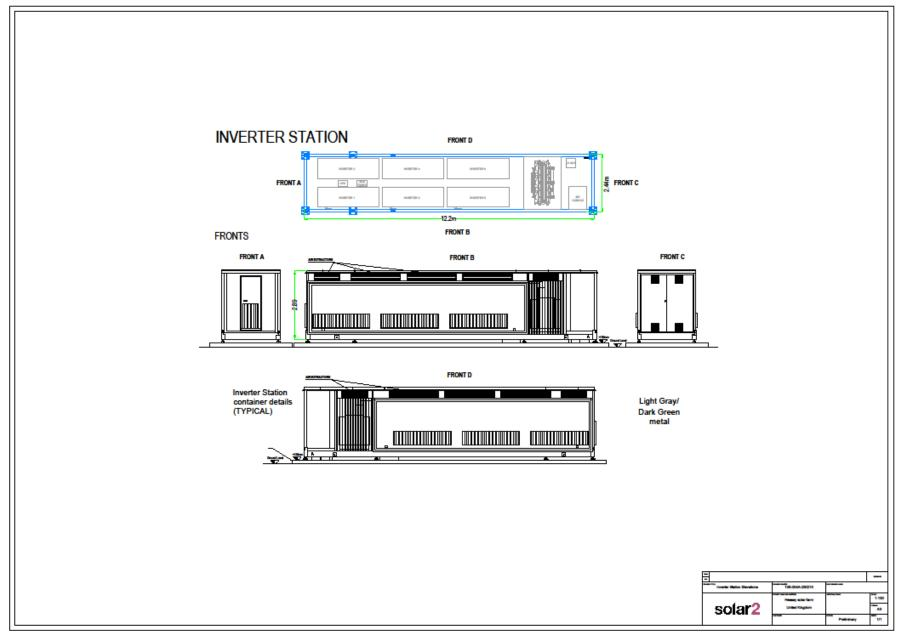


Proposed DNO Details



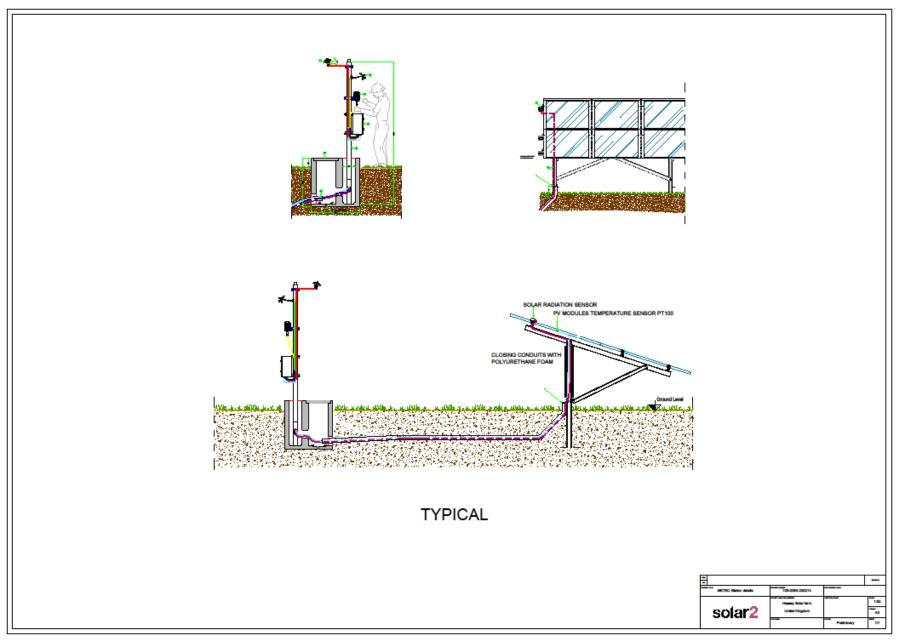


Inverter Station Proposed Details



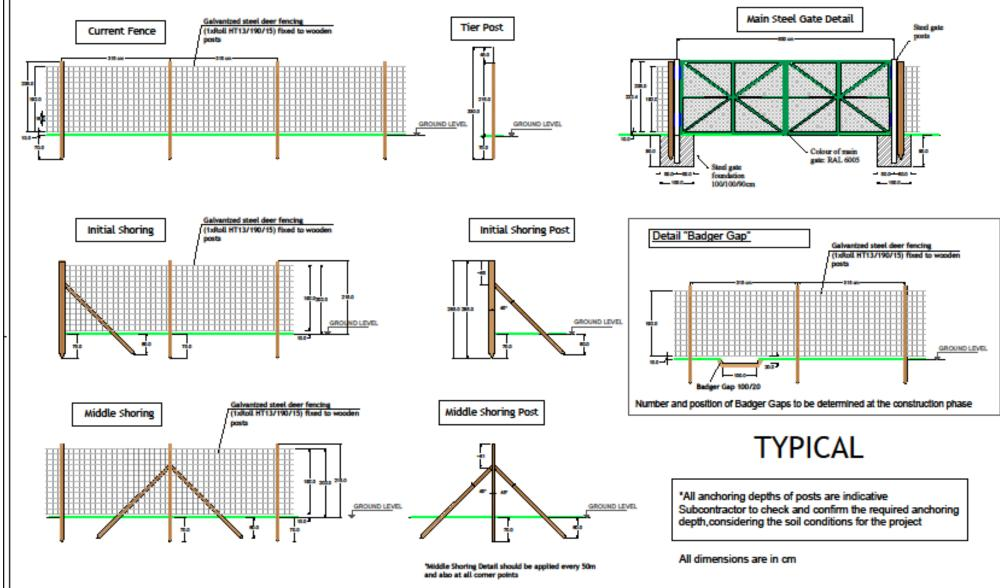


Meteo Station Details





Typical Fencing Details





The state of the s

Proposed CCTV
Pole – Typical
Arrangement

